INFORMATION BOOKLET ON

WILTON'S HISTORIC DISTRICTS

& HISTORIC PROPERTIES





Lambert House, 1726

Historic District #1



Hurlbutt Street School House, 1834

Historic District #4



Fitch House, 1772

Historic District #5



17 West Church Street, Gerogetown, 1888

Historic District #6

LAMBERT CORNERS



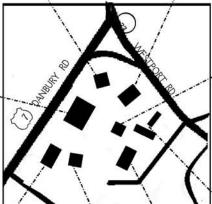
Lambert Overseers Cottage, c.1800

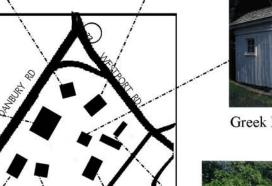


Kent District School, c.1843



David Lambert House, c.1726





Hurlbutt Street General Store & Post Office, c.1889



Greek Revival Privy, c.1830



Cannon General Store, c.1790 Corn Crib, c. 1890



Wilton Railroad Station, 1852



George A. Davenport Barn, c.1860



Daniel Gregory House 11 Belden Hill Road, 1775



Deodate Davenport House 108 Ridgefield Road, 1791



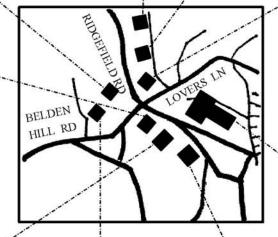
Halsey House 98 Ridgefield Road, 1934




Winton House 80 Ridgefield Road, 1926



Nathan Comstock House 77 Ridgefield Road, 1832





Congregational Church, 70 Ridgefield Road, 1790



Old Town Hall 69 Ridgefield Road, 1832

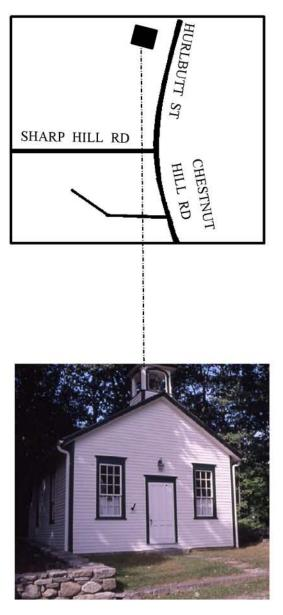


Alan Spirer House 16 Deacon's Lane, 1988



Original Congregational Church Parsonage 65 Ridgefield Road, 1810

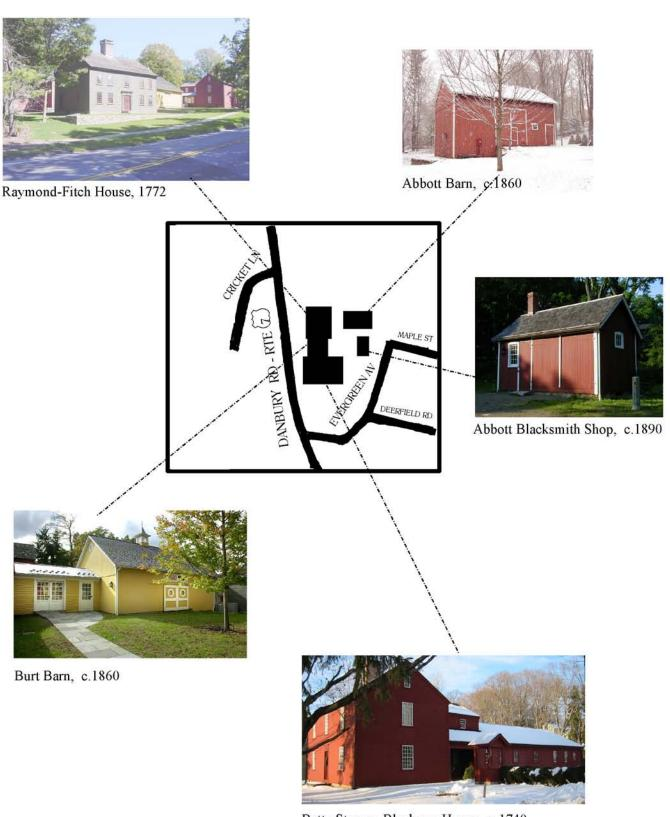
HURLBUTT STREET SCHOOL HOUSE, 1834



Hurlbutt Street School House, 1834

WILTON HISTORICAL SOCIETY & HERITAGE MUSEUM COMPLEX

includes former Historic District #3



Betts-Sturges-Blackmar House, c.1740

GEORGETOWN NEIGHBORHOOD



21 West Church Street, 1870



25 West Church Street, 1879

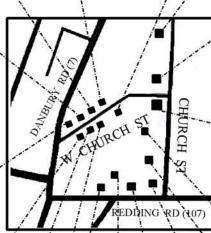


32 West Church Street, c.1960



49 Church Street, c.1870





17 West Church Street, 1888



THE PART OF

Bouton Funeral Home

Georgetown Methodist Church 37 Church Street, 1857



13 West Church Street, 1912



29 Redding Road, c, 1860



Georgetown Methodist Church Parsonage 33 Church Street, 1866



16 West Church Street, 1870



25 Redding Road, c.1910



23 Church Street, c.1915



22 West Church Street, 1930



27 Redding Road, c.1859



